ROSEMONT MOUNT ROYAL



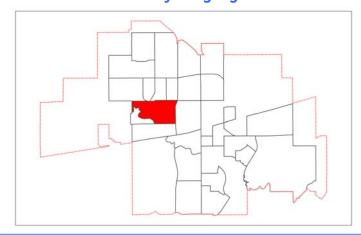
Introduction

Last update: March 2015

Area: West Zone

Ward: Ward 8, Councillor Mike O'Donnell

City of Regina Map with Rosemont/ Mount Royal Highlighted



Neighbourhood Profiles

The Neighbourhood Profiles are documents developed by the City of Regina Planning Department. The profiles provide demographic information and highlight the key issues and characteristics of each residential neighbourhood in Regina. The Neighbourhood Profiles use the Community Association boundaries to establish the neighbourhoods.

The Neighbourhood Profiles have four sections. The four sections considered together should provide some understanding of the neighbourhood.

- 1. Narrative This section presents historical information, current highlights and the features that contribute to the uniqueness of the neighbourhood.
- 2. Community Resources This section maps each neighbourhood's key community assets and resources. Forty-four items have been identified on the legend as possible items to map.
- 3. Demographic, Social and Economic Statistics This section provides information on the neighbourhood population and their demographic, social and economic characteristics using largely the data from the 2011 Census. Statistics Canada completes a Census of the Canadian population every five years. The section will be updated as new Census data becomes available.
- 4. City of Regina and Community Information This section provides additional demographic, social and economic information using City of Regina and other community data. The section will be updated on an ongoing basis as data becomes available.

The Neighbourhood Profiles are intended to present basic characteristics on the neighbourhood. For further information on this neighbourhood or other neighbourhoods in Regina, please contact the City of Regina at 306-777-7000 or visit Regina.ca.

Complete Neighbourhoods

The Neighbourhood Profiles align with *Design Regina: The Official Community Plan*¹ and in particular with the concept of complete neighbourhoods. The Neighbourhood Profiles highlight many of the aspects important to supporting complete communities, including diverse housing options, parks, density, transportation and the integration between neighbourhoods.

The City of Regina is committed to building complete neighbourhoods that are living, dynamic and unique entities that evolve over time. The concept of complete neighbourhoods is applicable to every area of the city, but it recognizes the unique aspects that differentiate one neighbourhood from another.

Complete neighbourhoods are places where residents enjoy their choices of lifestyles, food, housing options, employment, services, retail and amenities, multi-modal transportation, and educational and recreational facilities and programs.

Most importantly, complete neighbourhoods provide easy access to the daily life necessities for people of all ages, abilities and backgrounds in an engaging and adaptable urban environment.

Complete Neighbourhoods provide:

- Safe, accessible and connected modes of transportation including roads, transit and cycling and pedestrian routes;
- A diversity of rental and owned housing forms that are attainable to a range of incomes for a variety of household types and sizes and for individuals of all stages of life;
- Convenient access to employment;
- Community resources, services and amenities to allow residents to meet most of their daily needs;
- Civic gathering areas, cultural resources and heritage features that contribute to a distinctive character and support a sense of place and community; and
- Access to parks, open space and the city's natural system.

Each neighbourhood within the city will face various infrastructure and land-use decisions required to create a complete neighbourhood. To identify each neighbourhood's needs, the City will require active and a wide-ranging public participation process that includes identifying specific needs.

¹ An Official Community Plan (OCP) is the keystone of a municipality's long-term strategic direction. It is essential to managing further growth and development. An OCP provides a comprehensive policy framework to guide the physical, environmental, social and cultural development of the municipality.

ROSEMONT/ MOUNT ROYAL



Neighbourhood Profile

Rosemont/Mount Royal neighbourhood, past and present

The Rosemont/Mount Royal neighbourhood is bordered by the Prairie View, Normanview West, Normanview and Regent Park neighbourhoods to the north of 1st Avenue North, the McNab neighbourhood to the south of Dewdney Avenue, the North Central neighbourhood to the east of Lewvan Drive and the Dieppe neighbourhood to the west of McCarthy Boulevard. Balbriggan Place, Belvedere, Coventry Place, Mount Royal, Rosemont North, Rosemont South and Transcona are located within the Rosemont/Mount Royal neighbourhood boundaries.

Rosemont and Mount Royal are mature neighbourhoods located in the west central section of Regina. Rosemont and Mount Royal (formerly Weavy Crick) Community Associations boundaries were amalgamated in 1988, creating one of the larger neighbourhoods in Regina.



Aberdeen Park Rick Hansen Park



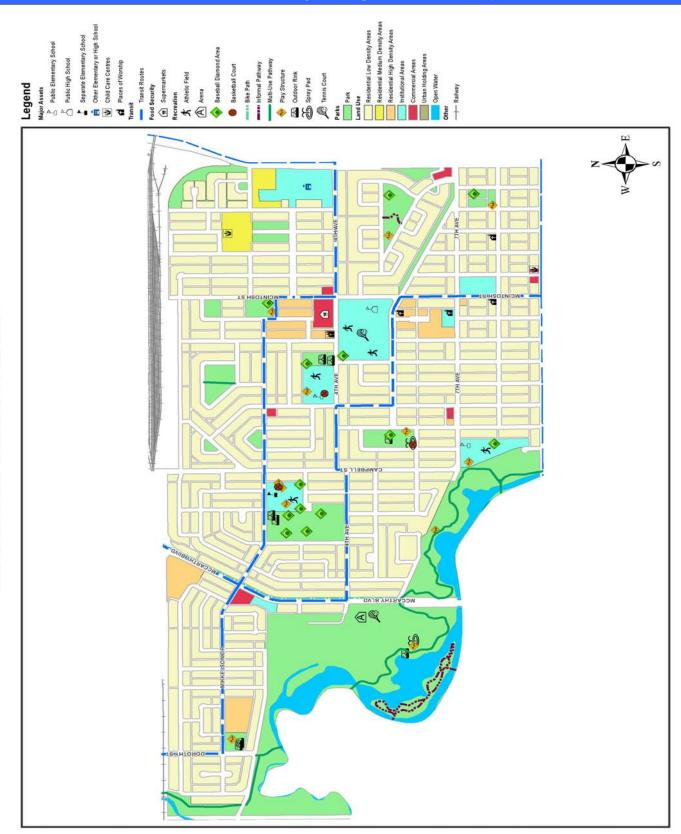
These neighbourhoods were developed primarily during 1946 to 1960. Additional development occurred in the west section of the neighbourhood from 1961 to 1980. The neighbourhood is made-up predominately of single-detached dwellings; however, there are also some older apartments and substantial numbers of recent multi-unit infill developments.

Rosemont/Mount Royal includes the A. E. Wilson Park walkway and Rick Hansen Park, which has been recognized for its accessible design. There are several other parks and green spaces in the neighbourhood. The neighbourhood has four schools. Rosemont has a small shopping centre and a number of restaurants.

Representatives of the Rosemont/Mount Royal Community Association identify the friendly people and the small town feel of the community as the things they like best about the neighbourhood. They also appreciate that the neighbourhood is easy to get around and has a sense of safety and security.

ROSEMONT MOUNT ROYAL

Rosemont/Mount Royal Neighbourhood Map



Background on the Census and the National Household Survey (NHS)

In the past, the Census of Canada conducted by Statistics Canada consisted of a short-form questionnaire sent to all Canadian households and the long-form questionnaire. The latter, sent to 20 per cent of all Canadian households contained an additional 53 questions on top of what included in the short-form. Both questionnaires were mandatory.

In 2011, the short-form Census remained mandatory and three language-related questions were added in addition to the standard questions on age, sex, marital status, families, households and language. As with prior Censuses, this questionnaire was sent to all Canadian households.

The previous mandatory long-form Census was replaced by the voluntary National Household Survey and was sent to 30 per cent of Canadian households. The questions asked in the survey were similar to the earlier long-form censuses.

Among those households selected in Regina to complete the National Household Survey, approximately 78 per cent responded to the survey. The response rates vary at the neighbourhood level.

Data Quality

Census

Statistics Canada advises caution when comparing the results of the 2011 Census with the results of previous Censuses for some data sets.

National Household Survey

- Non-response bias: Certain groups of people are historically less inclined to respond to surveys (e.g.
 people with lower education and/or income levels, immigrants, etc), which means that that these groups
 could be under-represented in the results.
- Data availability: Low response rates may compromise the availability of data at small levels of geography (e.g. neighbourhoods).

Geography

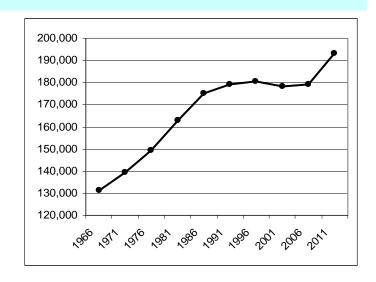
The Neighbourhood Profiles use the Community Association boundaries to establish the neighbourhoods. The information on the neighbourhood population and their demographic, social and economic characteristics were derived by aggregating data published by Statistics Canada in what are called Dissemination Areas (DAs). In more than one-half of the neighbourhoods, these align exactly with the Community Association neighbourhood boundaries. In most of the remaining ones there are only very small differences between the DA boundaries and the neighbourhood boundaries. There is one exception - therefore the data for Cathedral was complied from a special tabulation prepared by Statistics Canada.

Population

Regina Total Population and Percentage Change, 1966 to 2011

Regina City Population, 1966 to 2011

	Population as of	Average Annual
	June	Increase
1966	131,127	3.2%
1971	139,479	1.2%
1976	149,593	1.4%
1981	162,894	1.7%
1986	175,064	1.4%
1991	179,183	0.5%
1996	180,404	0.1%
2001	178,225	-0.2%
2006	179,246	0.1%
2011	193,100	1.5%

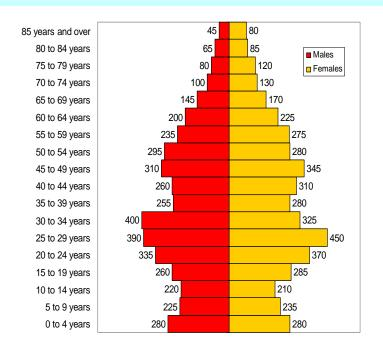


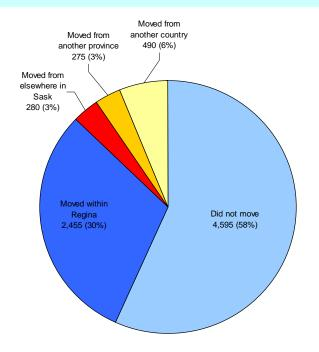
Total Population, Rosemont/Mount Royal and Regina, 2006 to 2011

	2006	2011	Percentage Change 2006 to 2011
ROSEMONT/MOUNT ROYAL	The 2006 and 2011 data cannot be compared.	8,535	n/a
REGINA	179,246	193,100	7.7%

Age Structure, Rosemont/Mount Royal, 2011 2011 Census

Population Mobility, Rosemont/Mount Royal, 2006 to 2011 2011 NHS



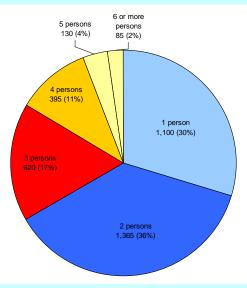


Living Arrangements

Households by Household Size, Rosemont/Mount Royal and Regina, 2011 2011 Census

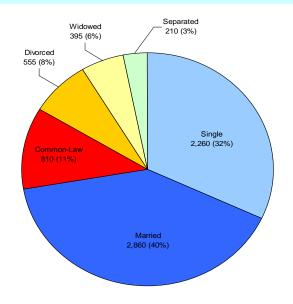
		ROSEMONT MOUNT ROYAL		REGINA	
	Number	Number Percentage		Percentage	
Total Number of Households	3,700	100%	79,610	100%	
One Person	1,100	30%	23,800	30%	
Two Persons	1,365	36%	27,130	34%	
Three Persons	620	17%	12,185	15%	
Four Persons	395	11%	10,700	13%	
Five Persons	130	4%	3,805	5%	
Six or More Persons	85	2%	2,000	3%	

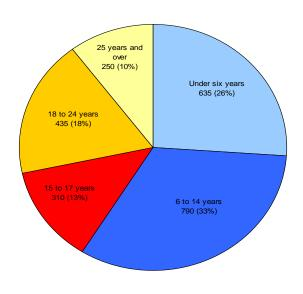
Number of Households by Household Size, Rosemont/Mount Royal, 2011 2011 Census



Population Aged 15 and Over by Marital Status, Rosemont/Mount Royal, 2011 2011 Census

Number of Children Living at Home by Age, Rosemont/Mount Royal, 2011 2011 Census



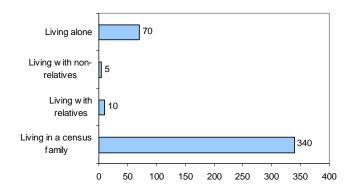


Families Headed by a Lone Parent, Rosemont/Mount Royal and Regina, 2011 2011 Census

Population Aged 65 and Over by Living Arrangements, Rosemont/Mount Royal, 2011

2011 Census

	Total Lone Pare		ent Families	
	Families	Number	Percentage	
ROSEMONT MOUNT ROYAL	2,430	625	26%	
REGINA	52,790	10,090	19%	



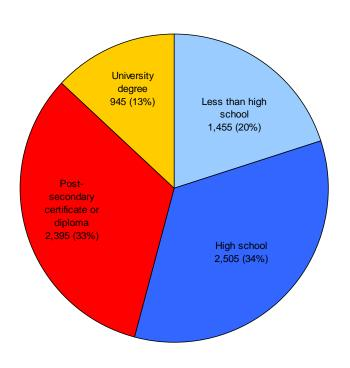
Education, Employment & Income

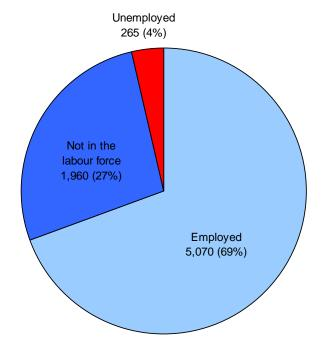
Population Aged 15 and Over by Highest Certificate, Diploma or Degree, Rosemont/Mount Royal, 2011

2011 Census

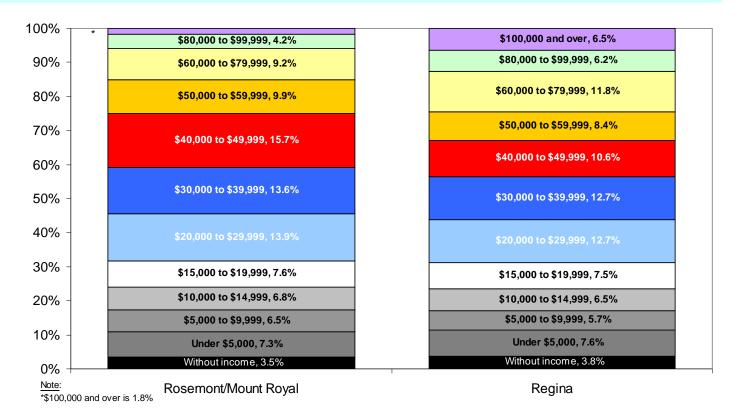
Labour Force Participation, Rosemont/Mount Royal, 2011

2011 Census





Distribution of Income of Individuals Aged 15 and Over, Rosemont/Mount Royal and Regina, 2010 NHS



Household Total Income, Rosemont/Mount Royal, 2010 2011 NHS

	Before Tax	After Tax
Without Income	-	-
Under \$5,000	115	115
\$5,000 to \$9,999	45	40
\$10,000 to \$14,999	150	150
\$15,000 to \$19,999	115	120
\$20,000 to \$29,999	275	345
\$30,000 to \$39,999	320	460
\$40,000 to \$49,999	415	400
\$50,000 to \$59,999	340	435
\$60,000 to \$79,999	645	690
\$80,000 to \$99,999	440	390
\$100,000 and over	865	575
Average Household Income	\$70,082	\$59,911
Median Household Income	\$62,744	\$55,453

Population with After Tax Income Below the Low Income Measure, Rosemont/Mount Royal and Regina, 2010 NHS

	Rosemont/Mount Royal Number Percentage		Regina		
			Number	Percentage	
Total Persons in Low Income Households	1,000	12 %	24,035	13%	
Less than 18 years	245	16%	7,535	19%	
18 to 64 years	655	11%	13,800	11%	
65 plus years	95	10%	2,705	12%	

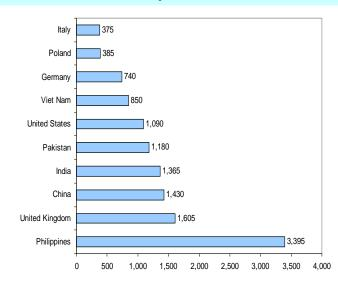
Diversity

Aboriginal Identity, Rosemont/Mount Royal and Regina, 2011 2011 NHS

	Number	Percentage
Rosemont/Mount Royal Population	8,520	100%
Aboriginal Identity	930	11%
Non-Aboriginal Identity	7,580	89%

Regina Population	189,745	100%
Aboriginal Identity	18,750	10%
Non-Aboriginal Identity	170,995	90%

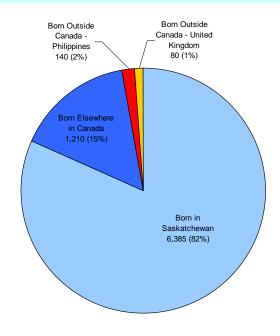
Immigrant Population by Country of Birth, Regina, 2011 (Top 10) 2011 NHS



Immigrant Population by Year of Immigration, Rosemont/Mount Royal, 2011 2011 NHS

	Number	Percentage
Total Immigrant Population	845	100%
Before 1971	230	27%
1971-1980	35	4%
1981-1990	55	7%
1991-2000	40	5%
2001-2005	90	11%
2006-2011	385	46%

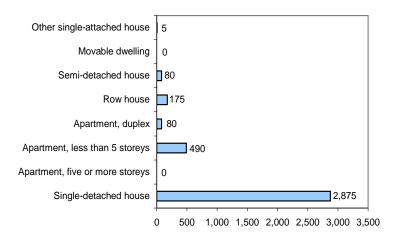
Most Common Place of Birth, Rosemont/Mount Royal, 2011 (Top 4) 2011 NHS

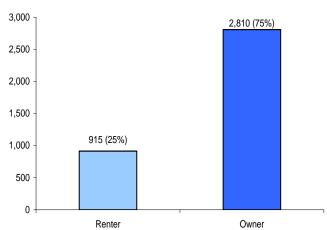


Housing

Private Dwellings by Structure Types, Rosemont/Mount Royal, 2011 2011 Census

Private Dwellings by Tenure for Rosemont/Mount Royal, 2011 2011 NHS

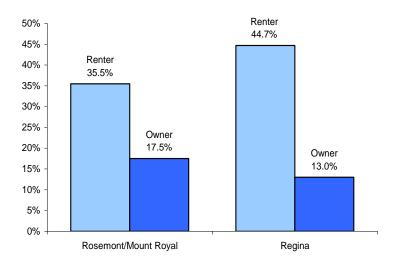


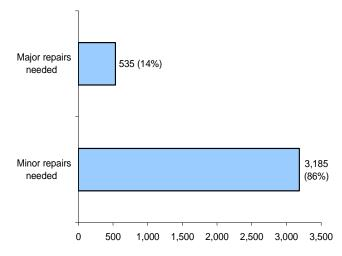


Households Spending 30% or More of Household Income on Shelter, Rosemont/Mount Royal and Regina, 2011 2011 NHS

Private Dwellings Requiring Major and Minor Repairs, Rosemont/Mount Royal, 2011

2011 NHS

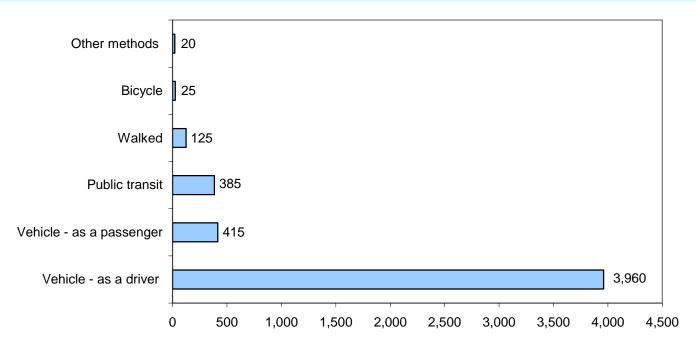




Transportation

Method of Travel to Place of Work Among Those in the Labour Force, Rosemont/Mount Royal, 2011

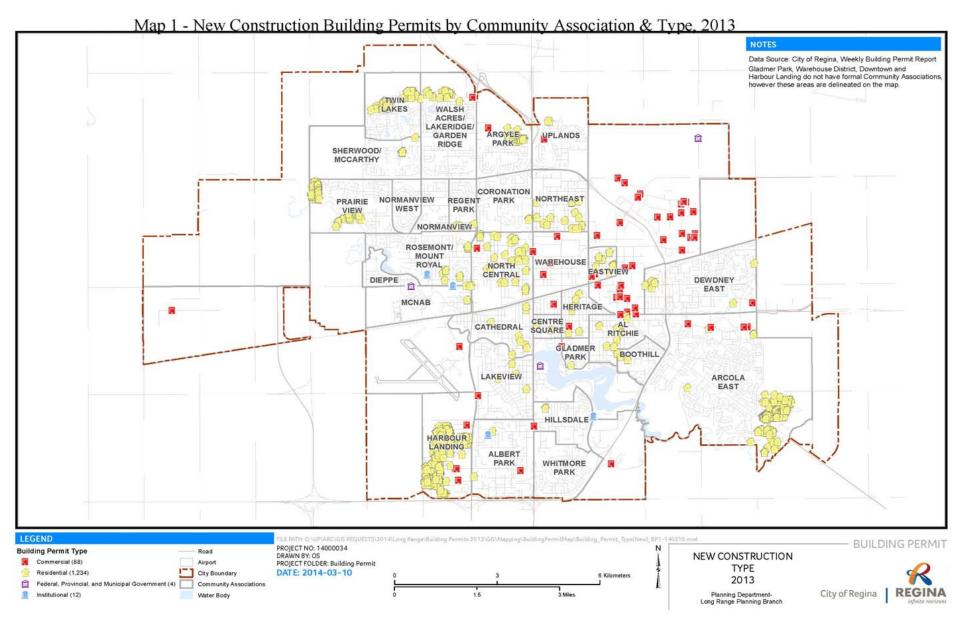
2011 NHS



Notes:

- 1) The source of all information in this section of the Neighbourhood Profiles is from Statistics Canada, 2011 Census of Population and National Household Survey.
- 2) To ensure confidentiality, Statistics Canada has rounded the values of the data either up or down to a multiple of 5 or 10.
- 3) The percentages in some of the tables and figures have been rounded and may not add to 100%.
- 4) All of the figures except the total population and the breakdown by age and sex are based on the population living in private dwellings, that is, not in collective dwellings. Collective dwellings include rooming houses, hotels, motels, nursing homes, hospitals, staff residences, group homes, and corrections facilities. This means that the statistics for residents in neighbourhoods with a large portion of nursing homes such as McNab will not include a large portion of the residents.
- 5) The source of much of the historical information in the profiles is from *Regina: An Illustrated History* by J. William Brennan.

City and Community Data



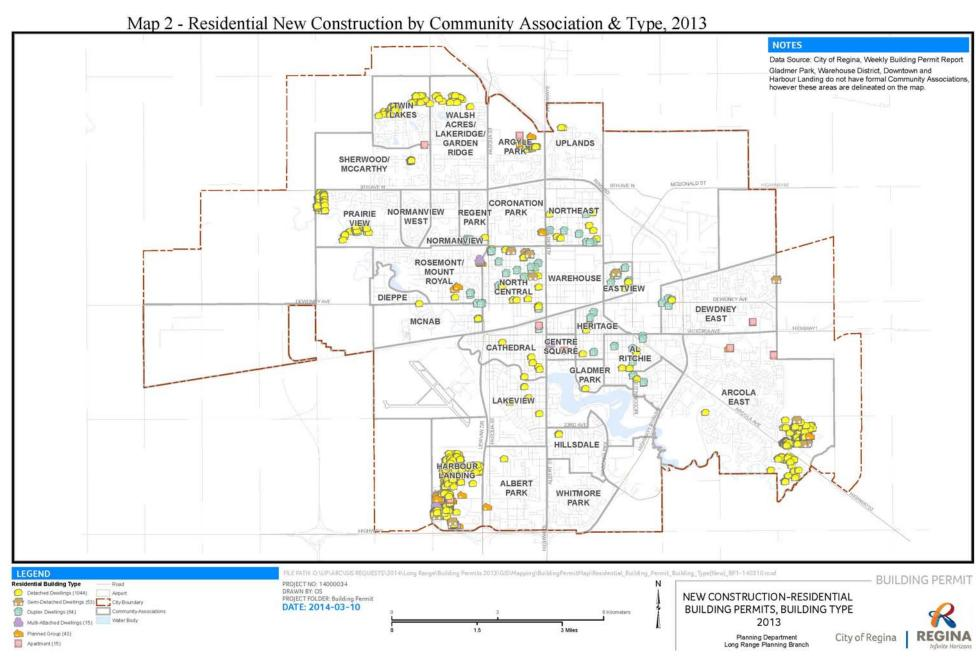
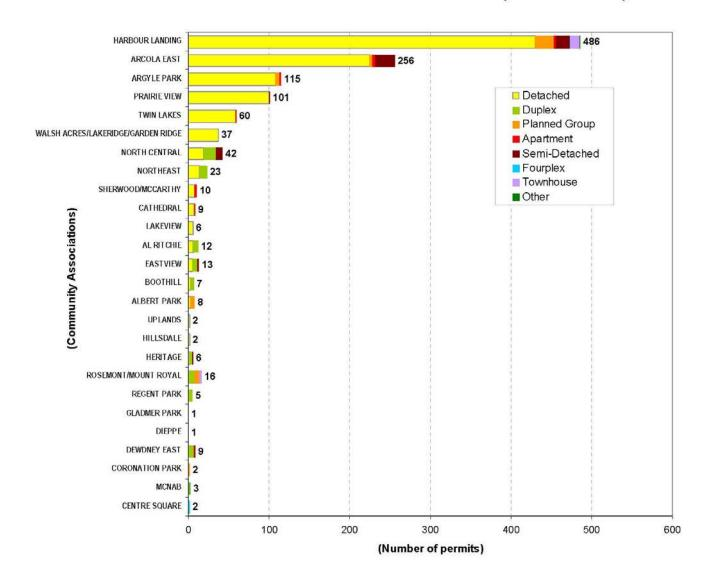
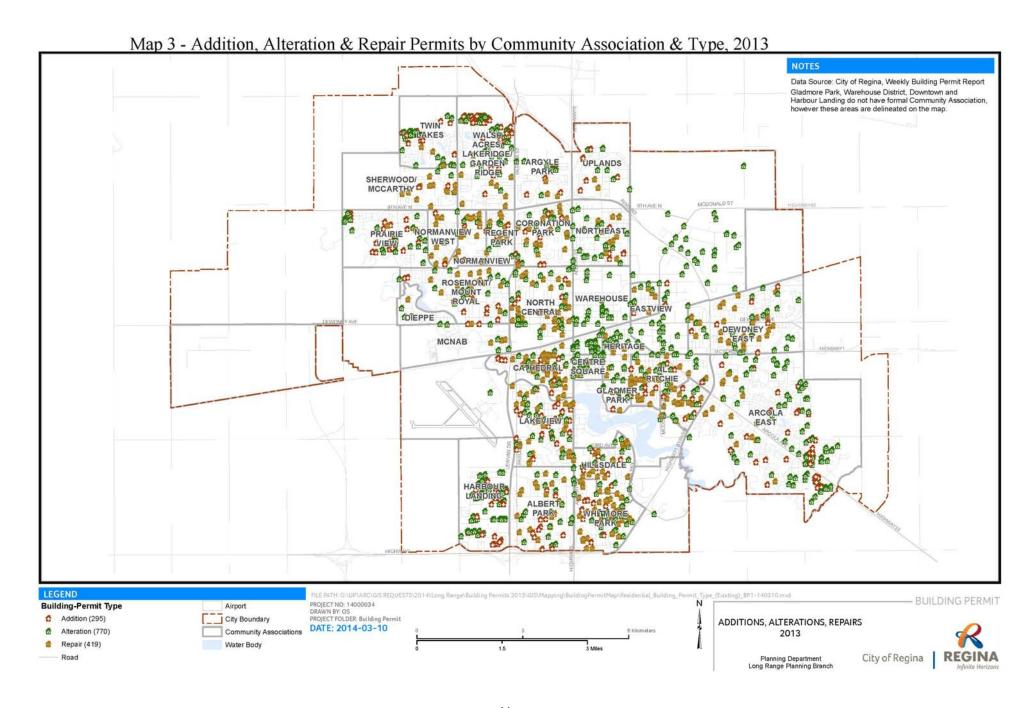


Figure 2 - Number of Residential New Construction Permits by Community Association, 2013





Regina has experienced significant population increases in the past decade due to a booming economy and the subsequent arrival of international immigrants. To meet the challenges and opportunities of the changes, Regina is constructing new buildings within existing neighbourhoods and developing new neighbourhoods.

These neighbourhoods are being planned and developed based on the concept of complete neighbourhoods. A key goal of complete neighbourhoods is to ensure the integration and interconnectivity of the new development with all adjacent neighbourhoods, the city and where appropriate the region.

The following provides information on the subdivisions under construction or approved in Regina and on the neighbourhoods adjacent to the new developments.

Table 1 - Subdivisions Under Construction or Approved in Regina, 2013

	Subdivision Under Construction or Approved In Regina	n Status	Projected Population at Full Build-Out	Projected Units at Full Build-Out
NOR	THWEST			
1	Somerset	Concept Plan approved; no construction yet	3,100	1,190
2	Kensington Greens	Under construction	1,650	550
3	Hawkstone (excluding industrial)	Under construction	4,535	1,885
4	Lakeridge Addition	Under construction; almost complete	1,197	415
5	Skyview	Under construction	1,722	684
6	Maple Ridge	Under construction	1,500	625
7	Westhill Park Ext (Edgewater)	Under construction	837	300
8	Fairways West	Under construction; almost complete	1,451	518
			15,992	6,167
sou	THWEST			
9	Harbour Landing	Under construction	13,140	5,107
			13,140	5,107
sou	THEAST			
10	The Creeks	Under construction	2,164	809
11	The Greens on Gardiner	Under construction	6,480	1,728
10	The Town (South)	Concept Plan approved (may be subject to change); no construction yet	4,085	1 497
12	The Town (South)	construction yet	12,729	1,487 4,024

Sources: City of Regina Planning Department estimates and Council approved concept plans

Adjacent Neighbourhoods

Kensington Greens is bordered by the City limits to the west and the other subdivisions within the Uplands neighbourhood to the north, south and east.

Hawkstone is bordered by the City limits to the north, Uplands to the east, Walsh Acres/Lakeridge/Garden Ridge to the west and the other subdivisions within the Argyle Park neighbourhood to the south.

Lakeridge Addition is bordered by Twin Lakes to the west and the other subdivisions within the Walsh Acres/Lakeridge/Garden Ridge neighbourhood to the north, south and east.

Skyview is bordered by Walsh Acres/Lakeridge/Garden Ridge to the east and the other subdivisions within the Twin Lakes neighbourhood to the north, south and west.

Maple Ridge is bordered by the City limits to the west and the other subdivisions within the Twin Lakes neighbourhood to the north, south and east.

West Hill Park Extension (Edgewater) is bordered by Sherwood McCarthy to the north, the City limits to the west and the other subdivisions within the Prairie View neighbourhood to the south and east.

Fairways West is bordered by other subdivisions within the Prairie View neighbourhood to the north, south, east and west.

Harbour Landing is bordered by Albert Park and Lakeview to the east and City limits to the south and west.

Appendix A - Definitions

Apartment with five or more

Storeys

A dwelling unit in a high-rise apartment building which has five or more storeys.

Apartment with less than five Storeys

A dwelling unit attached to other dwelling units, commercial units, or other non-residential space in a building that has fewer than five storeys.

Apartment/Flat in a Duplex

One of two dwellings, located one above the other, may or may not be attached to other dwellings or buildings.

Census Family

Refers to a married couple (with or without children), a common-law couple (with or without children) or a lone parent family.

Child Care Centre

The Province of Saskatchewan regulates child care services. The Province has classified child care services into four classifications. Child Care Centres are larger than the other three classifications and accommodate more than 12 children.

Children

Blood, step or adopted sons and daughters (regardless of age or marital status) who are living in the same dwelling as their parent(s), as well as grandchildren in households where there are no parents present.

Community Garden

A single piece of land gardened by a group of people for fruits, vegetables or flowers. Those community gardens shown on the map are located on City of Regina land or have a special working relationship with the City of Regina.

Community Resources

The broad support system provided by the public, private, and community sectors to enhance the quality of life in a community. It includes programs, services, amenities and physical structures such as schools, churches, libraries, parks and other cultural resources.

Density

The number of people inhabiting a given urbanized area, expressed by dividing the number of people by the given land area. Density can also refer to the total population, number of rooms or dwelling units, or available dwelling space (floor area). The land area can be expressed as a "gross" figure, or pared-down to a "net" usable land area.

Density (High)

The net density is greater than 50 units per hectare.

Density (Low)

The net density is less than 25 units per hectare.

Density (Medium)

The net density is 25-50 units/hectare.

Households

A person or a group of persons (other than foreign residents) who occupy the same dwelling and do not have a usual place of residence elsewhere in Canada. It may consist of a family group (census family) with or without other persons, of two or more families sharing a dwelling, of a group of unrelated persons, or of one person living alone.

Household Size

The members or persons occupying a private dwelling.

Labour Force Persons who during the week of May 1 to May 7, 2011 were either employed

or unemployed.

Lone Parent Mothers or fathers, with no married spouse or common-law partner present,

living in a dwelling with one or more children.

Low Income Measure (after tax

income)

The low income measure after tax is a fixed percentage (50 per cent) of median adjusted after-tax income of households observed at the person level, where "adjusted" indicates that a household's needs are taken into account (e.g. a household's needs increase as the number of members in a

household increases).

Major Repairs A "condition of dwelling" category that includes needing major repairs such

as dwellings with defective plumbing or electrical wiring or dwellings

needing structural repairs to walls, floors or ceilings.

Median The midpoint in a range of values with one half above the median and one

half below. Compared with the average value, the median is not affected as

much by relatively large or small values.

Minor Repairs A "condition of dwelling" category that includes dwellings needing only

minor repairs such as dwellings with missing or loose floor tiles, bricks or

shingles or defective steps, railing or siding.

Mobile Home A single dwelling designed and constructed to be transported on its own

chassis and capable of being moved to a new location on short notice.

Not in the Labour Force Persons aged 15 years and over who are not employed or unemployed. They

are not working and are not looking for work.

Other Movable Dwelling A single dwelling, other than a mobile home, used as a place of residence,

but capable of being moved on short notice, such as a tent, recreational

vehicle, travel trailer, houseboat or floating home.

Other Single-Attached House A single dwelling that is attached to another building and that does not fall

into any of the other categories, such as a single dwelling attached to a non-residential structure (e.g. a store or a church) or occasionally to another

residential structure (e.g. an apartment building).

Personal Care Homes Personal Care Homes are private, for-profit, licensed businesses. They

provide a range of services and programs to assist residents in performing activities of daily living. Personal Care Homes are regulated by the province of Saskatchewan and licensed by the Regina Qu'Appelle Health Region. Resident capacity in Personal Care Homes ranges from one to 106. Those

shown on the map have 15 or more residents.

Private Dwelling A separate set of living quarters where a person or group of persons reside.

Row HouseOne of three or more dwellings joined side by side (or occasionally side to

back), such as a townhouse or garden home, but not having any other

dwellings either above or below.

Semi-Detached House One of two dwellings attached side by side (or back to back) to each other,

but not attached to any other dwelling or structure (except its own garage or

shed).

Single-Detached House A single dwelling not attached to any other dwelling or structure (except its

own garage or shed).

Special Care Homes Special Care Homes are long-term care facilities for residents requiring on-

going assistance. The Regina Qu'Appelle Health Region operates or

contracts the operation of Special Care Homes.

Spending on Shelter/Shelter

Cost

Includes expenses such as the monthly rent (for tenants) or the mortgage payment, property taxes and condominium fees (for owners) and the costs of electricity, heat, municipal services, etc. If these costs exceed 30 per cent of the total household income, Canada Mortgage and Housing Corporation and

the provinces consider the household to be overspending on shelter.

Structural Type of Dwelling The structural characteristics and/or dwelling configuration, that is, whether

the dwelling is a single-detached house, an apartment in a high-rise

building, a row house, a mobile home, etc.

Supermarkets Supermarkets offer a selection of fresh, frozen, and canned food in each of

the food groups so it will always be possible to purchase healthy ingredients at these kinds of stores. Some smaller establishments are included on the map even though their selection of foods is more limited than in the larger

establishments.2

Tenure Refers to whether some member of the household owns or rents the

dwelling.

Urban HoldingThe Urban Holding zone is designed to protect lands required for future

urban development from premature subdivision and development.

² This definition of supermarkets is from the report *Accessing Healthy Food Choices in Regina* prepared by Sask Trends Monitor in June 2012.